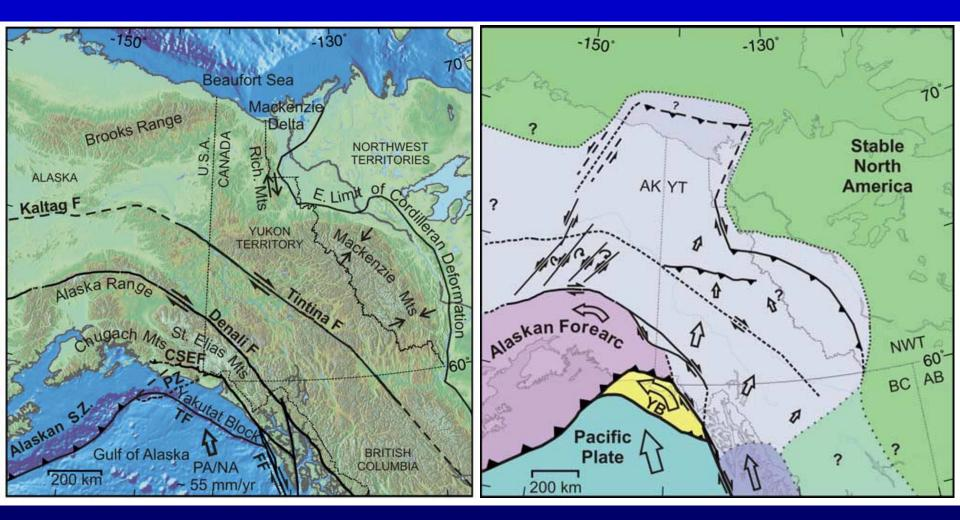
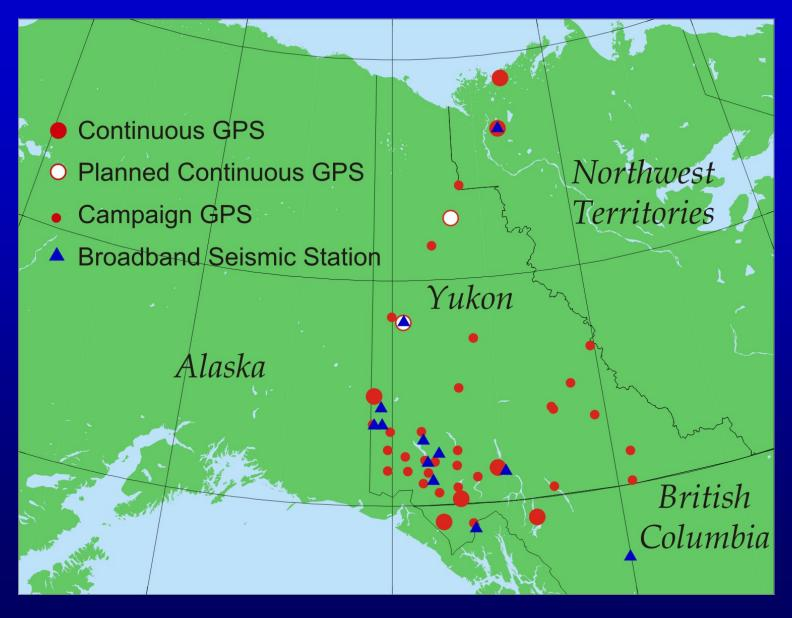
- 1. Under current funding system, LITHOPROBE type large projects unlikely.
- 2. GSC ongoing work in Yukon and Northern British Columbia helps constrain large-scale tectonic framework.
- 3. Research on Cascadia relevant to Alaska.
- 4. Direct participation in Alaska research by Canadian universities (e.g. Nedimovic, Dalhousie Univ; e.g. Calvert, Simon Fraser Univ).
- Willingness to collaborate/coordinate with U.S. projects (Eaton, Calgary Univ; Audet, Ottawa Univ)
- 6. Welcome deployment of instruments in Canada

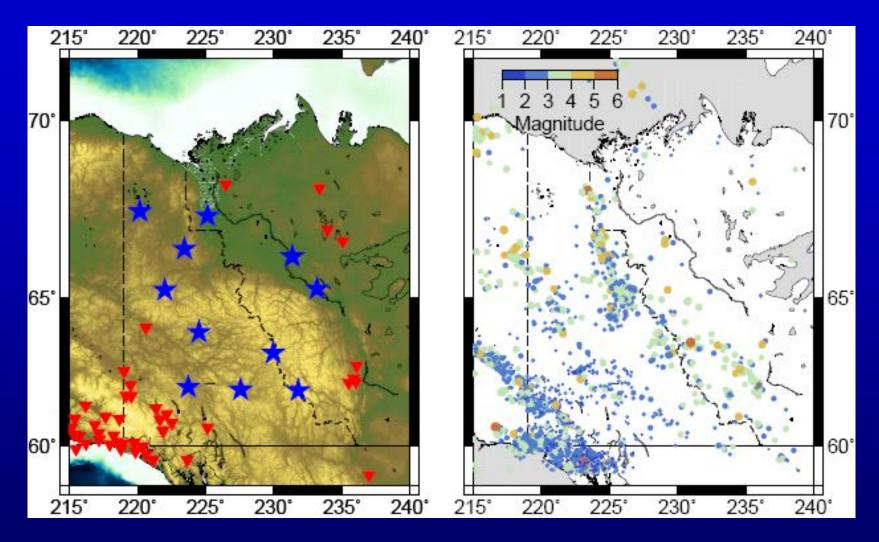
- 1. Under current funding system, LITHOPROBE type large projects unlikely.
- 2. GSC ongoing work in Yukon and Northern British Columbia helps constrain large-scale tectonic framework.
- 3. Research on Cascadia relevant to Alaska.
- 4. Direct participation in Alaska research by Canadian universities (Nedimovic, Dalhousie Univ; Calvert, Simon Fraser Univ).
- 5. Willingness to collaborate/coordinate with U.S. projects (Eaton, Calgary Univ; Audet, Ottawa Univ)
- 6. Welcome deployment of instruments in Canada

Current Deformation in the Northern Canadian Cordillera



GPS and Seismic Sites in Yukon

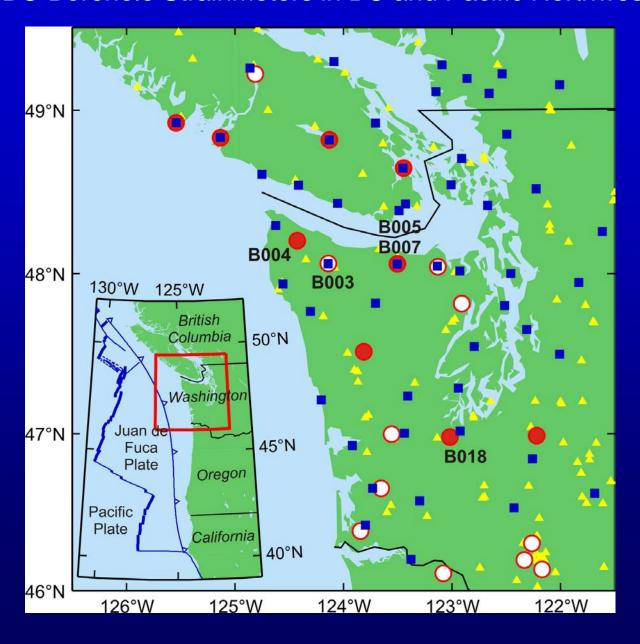




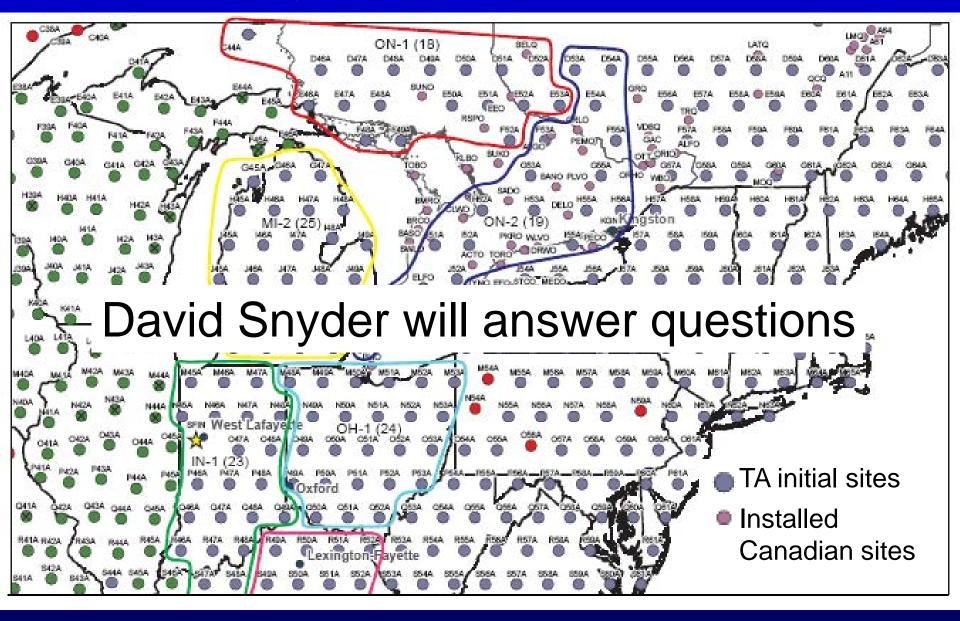
Pascal Audet's proposed station distribution

- 1. Under current funding system, LITHOPROBE type large projects unlikely.
- 2. GSC ongoing work in Yukon and Northern British Columbia helps constrain large-scale tectonic framework.
- 3. Research on Cascadia relevant to Alaska.
- 4. Direct participation in Alaska research by Canadian universities (Nedimovic, Dalhousie Univ; Calvert, Simon Fraser Univ).
- 5. Willingness to collaborate/coordinate with U.S. projects (Eaton, Calgary Univ; Audet, Ottawa Univ)
- 6. Welcome deployment of instruments in Canada

PBO Borehole Strainmeters in BC and Pacific Northwest



Transportable Array Initial Sites located in Ontario and Eastern States



- 1. Under current funding system, LITHOPROBE type large projects unlikely.
- 2. GSC ongoing work in Yukon and Northern British Columbia helps onstrain large-scale tectonic framework.
- 3. Research on Cascadia relevant to Alaska.
- 4. Direct participation in Alaska research by Canadian universities (Nedimovic, Dalhousie Univ; Calvert, Simon Fraser Univ).
- 5. Willingness to collaborate/coordinate with U.S. projects (Eaton, Calgary Univ; Audet, Ottawa Univ)
- 6. Welcome deployment of instruments in Canada

Research on Cascadia relevant to Alaska

- 1. Cascadia represents Alaska's past.
 - Cascadia is end-member young-slab subduction zone
 - Very young plate and ridge subduction in Tertiary Alaska
- 2. Cascadia represents Alaska's future.
 - Cascadia is at a late stage of earthquake cycle (since 1700)
 - Alaska is at a relatively early state (since 1964)
- 3. Cascadia reflects Alaska's present.
 - Episodic tremor and slip
 - Accretionary prism processes
 - Arc volcanism and related geochemistry
 - Forearc deformation
 -